





- Barwon Coast Committee of Management Incorporated
- Appointed by Victorian State Government DELWP to manage coastal Crown land
- 15km from 7W Collendina to 42W Connewarre, Victoria - foreshore & beaches of Ocean Grove & Barwon Heads, and includes part of the Barwon estuary



HarassedInjuredKilled





WHERE IS YOUR DOG NOW?

Keep your dog and others safe from harm



 Barwon Coast, DELWP, City of Greater Geelong, Parks Victoria, Victoria Police, Australian
Veterinary Association and Cherished Pets.

• Equitable use for all beach users.









- Dogs off leash
- Population shifts
- Waste
 - management
- Car parking
- Enviro & wildlife
- Signage

Federation University Predominant Issue

1 Dogs off-leash

- Reflected by local and visitors
- 45% negatively impacted their enjoyment of the beach
- 34% impacted by dogs on leash and dogs off leash

Federation University Community Impacts

- Community safety and well being
- Environmental Protection and conservation
- Individual rights and freedom
- Conflicts amongst other beach users.

Federation University Community Concerns

- 27% negative dog-dog or dog- human interactions
- 22.8% dog controls and compliance issues
- 22.3% fouling
- 18.1% safety concerns
- 9.8% environmental impacts

Federation University Summary of Survey Results

Dogs on beaches was an area of conflict for both dog owners and non-dog owners

Barwon Coast data

July 2016 – June 2018 totalled 150 reported incidents

- 75 incidents per year or
- 6.5 incidents per month.
- 71.7% agreed restricting activities for wildlife protection

Barwon Coast reported data showed

- 57 offences in prohibited zone
- 48 general non-compliance across the reserve
- 19 harassing causing nuisance
- 8 wildlife harassment
- 18 wildlife attacks

This does not take into account person injury and harm



Making it Legal

- 2007 agreement with CoGG under Section 26 (2A) Domestic (Feral and Nuisance Animals Act 1994
- This agreement allowed CoGG authorised officers to enforce our dog orders.
- Councils support for our dog orders were not gazetted until July 2009



TEMPORARY EXCLUSION ZONE FOR THE PROTECTION OF WILDLIFE, HOODED PLOVER BREEDING, CHICK ON BEACH NO CONTINUOUS ACCESS ALONG THE BEACH BETWEEN ACCESS TRACK 40W AND ACCESS TRACK 42W

TEMPORARY EXCLUSION ZONE SIGN, NO ACCESS ALONG BEACH

NO ACCESS, SIGNS AND BARRIER



BY ORDER OF BARWON COAST COMMITTEE OF MANAGEMENT INC, CROWN LAND (RESERVES) ACT 1978, REGULATIONS







TEMPORARY EXCLUSION ZONE FOR WILDLIFE PROTECTION ON THIS BEACH HOODED PLOVER CHICKS ON THE BEACH

NO ACCESS ALONG THE BEACH FROM THIS CAR PARK, 30W TO BEACH ACCESS 31W CYLINDERS

PLEASE USE THE NEXT CAR PARK, 31W CYLINDERS FOR BEACH ACCESS WALK WESTWARD ALONG THE BEACH thankyou





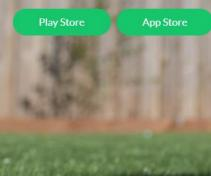
Criteria when making a submission

- 1 Access and Equity for all does it cater for all beach users: limited mobility, fear of dogs
- 2 Simplified Compliance is it easy to understand by all
- 3 Clear Simplified Signage can it be transferred to a sign in simplified and effective language/symbols
- 4 Personal Safety does it improve personal safety; including safe and equitable access to swimming beaches
- 5 Environmental Impacts has it enhanced the local environmental values.



Your Digital Companion

Pet-entially the best app for dog lovers.



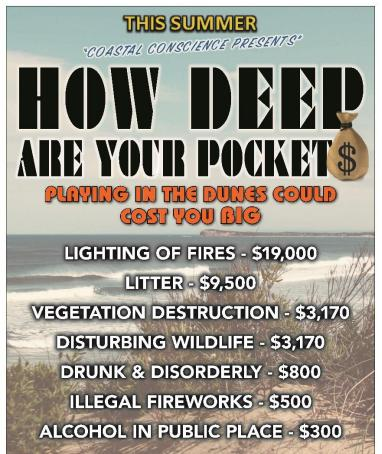






 Responsible Boating – free 5 knot stickers • Fisheries, Police, Ocean Grove Coastcare, activity providers, community paddlers





PENALTY VALUES MAY CHANGE WITHOUT NOTICE

CFA

TTY OF GREATER

GEELONG


Photo and artwork James Pende


Environment, Land,

Water & Planning

THIS SUMMER

"COASTAL CONSCIENCE PRESENTS"





http://barwoncoast.com.au/SOSlaunch

Gary McPike – <u>gary@barwoncoast.com.au</u> Maddie Glynn – <u>maddie@barwoncoast.com.au</u>

